



GIS Cloud: Sustainable Cities and Communities

Jaka Ćosić, Consultant

1st Learning Activity, SociSDG project, Berlin

15/02/18





Cloud solution: Key values



Safety Collaboration **Accessibility** Sustainability Efficiency Speed Simplicity



GIS Cloud "Collaborative mapping"

Connecting people. Connecting places.



Community



Engineers & Managers

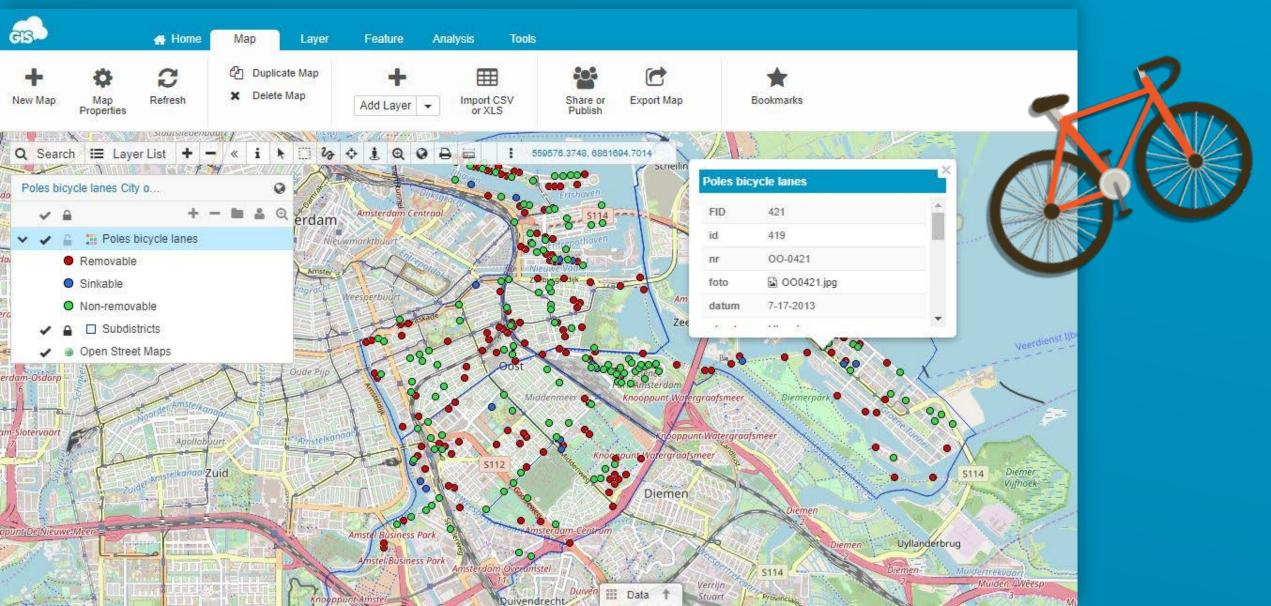


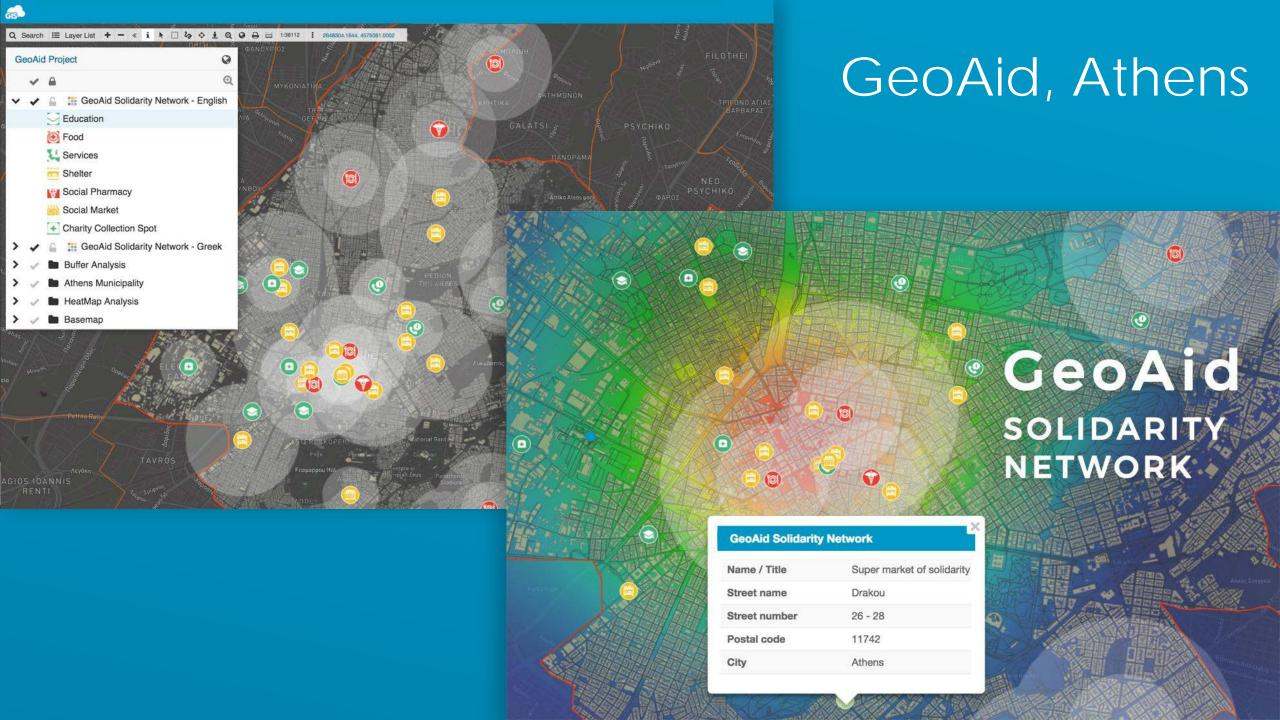






Maintenance of cyclist infrastructure, Amsterdam





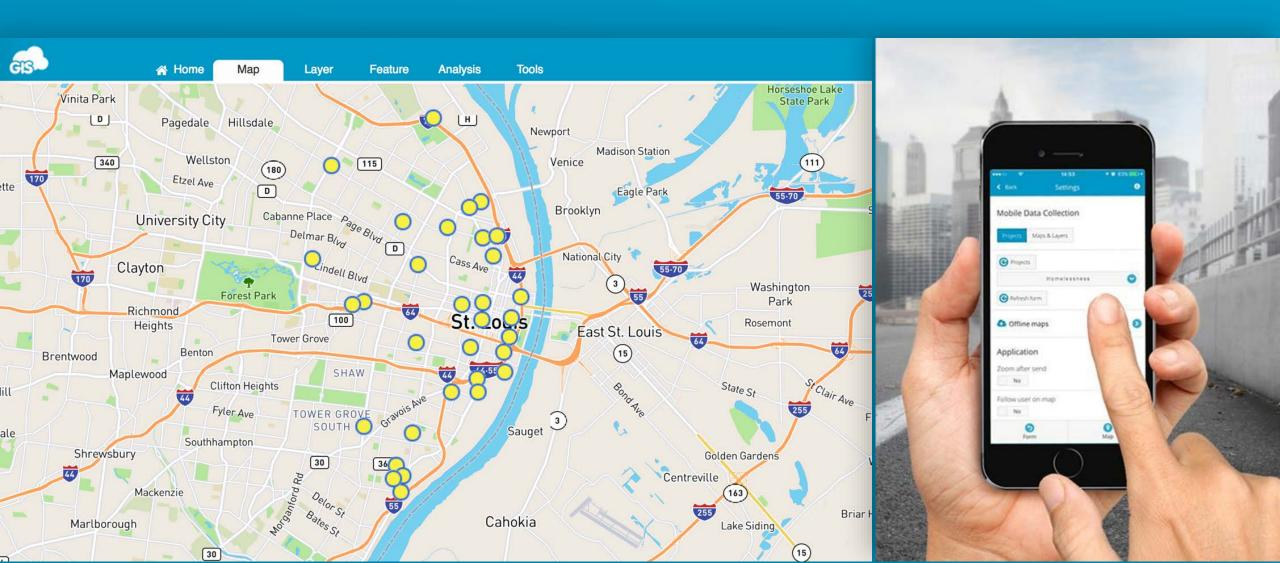


Pathogens in public transit - MetaSUB



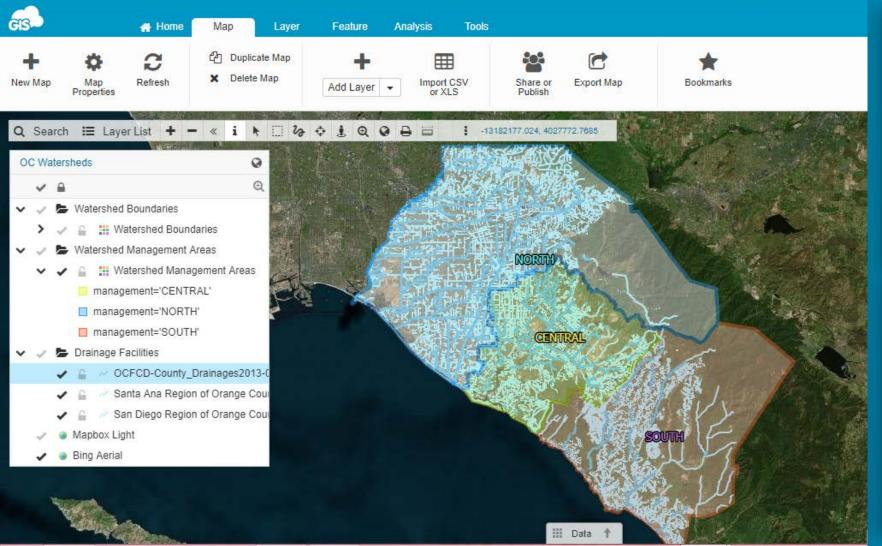


Point-In-Time Count Of Homlessness, St.Louis





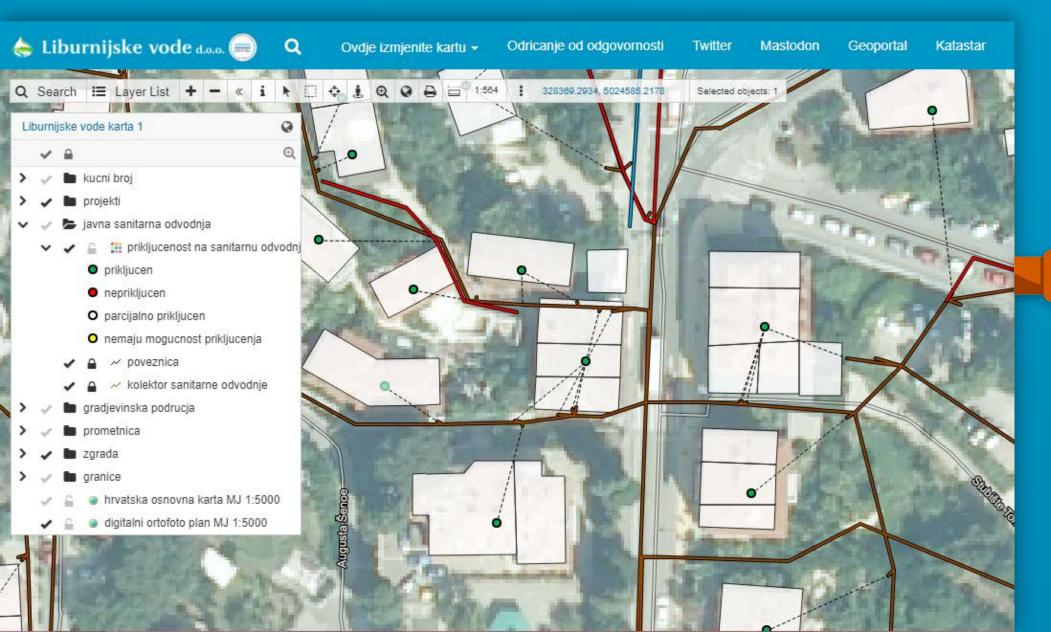
Public works & Water management, Orange County, CA







Liburnian Waters, Croatia







Give Clean Water, Liberija











MOBILE DATA COLLECTION

All-in-one solution

Field Workers

Collect data and report from the field



MAP EDITOR

Engineers & Managers

Manage data and your teams as you go





Decision Makers

Work with accurate information in real time



Public

Easy two-way communication with your community

MAP PORTAL

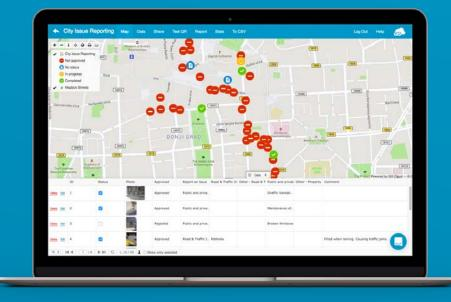


Complete Crowdsourcing

Or choose only the apps you need









Public Mobile App

(iOS & Android)

Admin Web App Public Web App



Who are we and where do we come from?

We are changing the world

+100,000 users Partners around the globe

All continents

Steady growth



Our culture. Green, sustainable, smart.



interoperability

Lidar

virtual reality

cloud

collaboration

big data

3D

What does the future hold?

Interactive map

offline

automatization

real-time

augmented reality

drones

interdiscipliary





Thank you for your attention!

Jaka Ćosić - <u>jaka@giscloud.com</u> 1st Learning Activity, SociSDG project, Berlin

15/02/18